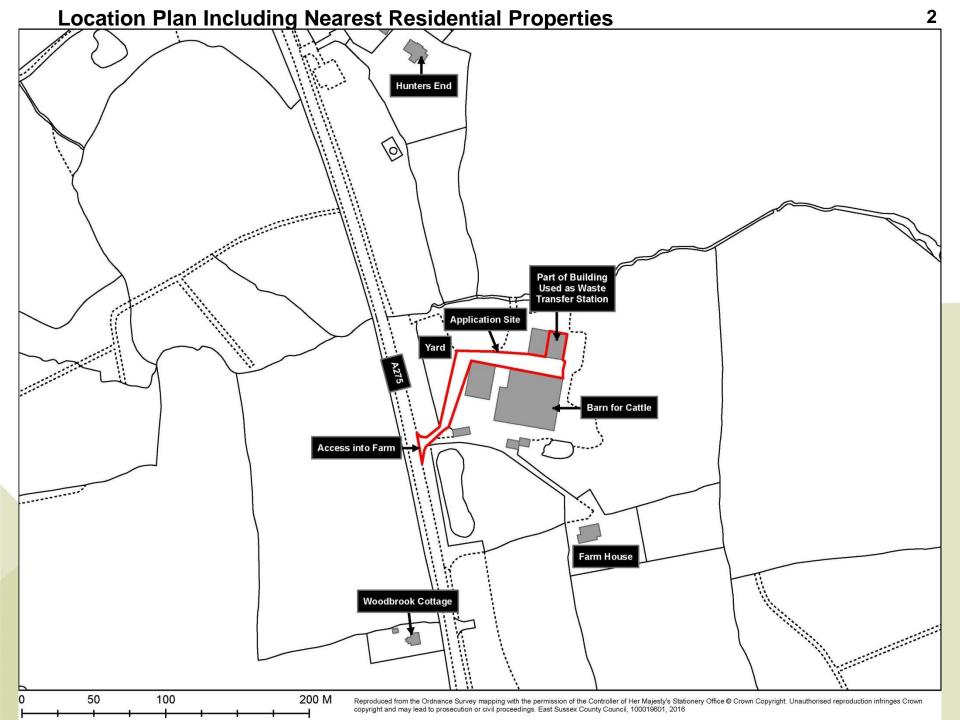
### LW/785/CM

Little Exceat Farm, South Road, South Common, South Chailey

Continued use of 2 no. bays in an agricultural general purpose building as a waste transfer station.



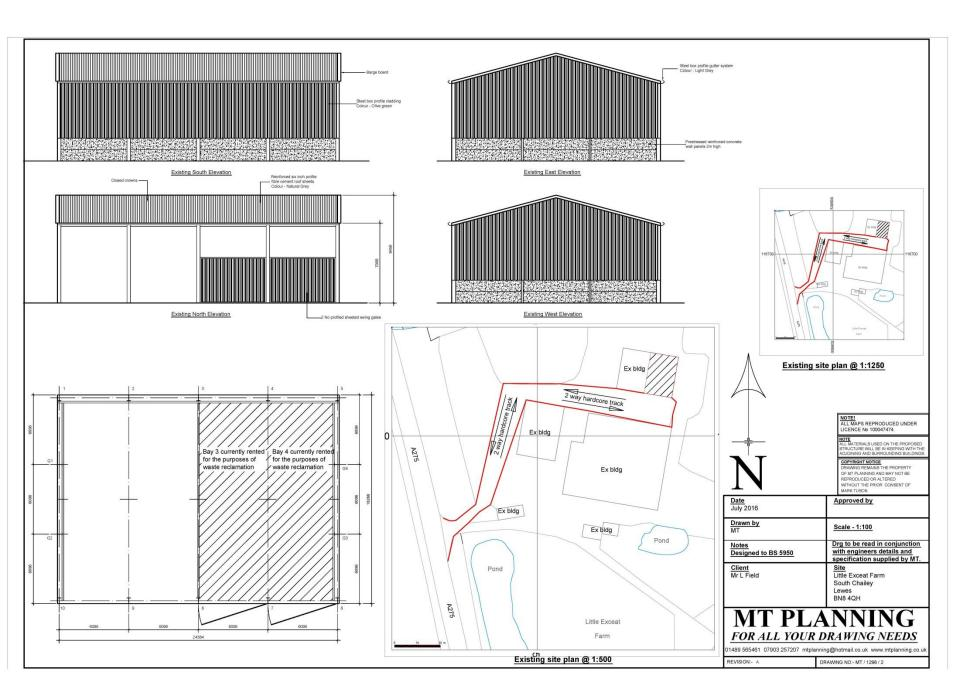




50 100

Reproduced from the Ordnance Survey mapping with the permission of the Controller of Her Majesty's Stationery Office © Crown Copyright. Unauthorised reproduction infringes Crown copyright and may lead to prosecution or civil proceedings. East Sussex County Council, 100019601, 2016

#### Site and layout plan



## Looking east along Farm access from A275 with application site access on left side



#### **Application site access into yard**



### **Looking west along Farm access from A275**



Western part of yard through which access is gained to the building used as a waste transfer station




Northern part of application site access through the groundworks depot yard




Application site building on left with waste transfer station in furthest 2 bays; building housing livestock on right



#### **Building used as a waste transfer station**



#### **Building used as a waste transfer station**



Part of building used for agricultural purposes adjoining waste transfer station



Part of building used for agricultural purposes adjoining waste transfer station



# Access between farm buildings within yard but not identified as application site access



#### **Looking north along A275 from Farm access**



### **Looking south along A275 from Farm access**



## LW/785/CM

Little Exceat Farm, South Road, South Common, South Chailey

Continued use of 2 no. bays in an agricultural general purpose building as a waste transfer station.

